

Your Trusted Water Resource

Region 11: Guadalupe Regional Flood Planning Group Meeting

Tuesday, June 27, 2023 2:00pm



Call to Order

Agenda Item 1

- 1. Attendance
- 2. Individuals attending in-person, please sign-in



Welcome

Agenda Item 2



GBRA.ORG

Approval of Meeting Minutes

Agenda Item 3

1. Approval of meeting minutes from May 3, 2023 Region 11 RFPG Meeting.





Meeting Minutes

Region 11 Guadalupe Regional Flood Planning Group Meeting May 3, 2023 at 2:00 PM

Guadalupe-Blanco River Authority River Annex (905 Nolan Street, Seguin, TX 78155)

Roll Call:

Voting Member	Interest Category	Present (x) / Absent () / Alternate Present (*)
Doug Miller Melissa Reynolds*	Agricultural	Х
John Johnston	Counties	X
Lon Shell	Counties	X
Bobby Christmas	Electric Generating Utilities	
Annalisa Peace Bill Barker*	Environmental	X
Doug Sethness Jennifer Urban*	Flood districts	*
Vacant	Industries	
Joseph Pantalion John Espinoza*	Municipalities	*
Ken Gill	Municipalities	X
Dr. Kimberly Meitzen	Public	X
R. Brian Perkins Charlie Hickman*	River Authorities	
Tara Bushnoe	River Authorities	X
Gian Villarreal Tami Norton*	Small Business	X
Ronald (Ron) Fieseler Ben Eldridge*	Water Districts	Х
Steven Fonville	Water Utilities	X

Non-voting Member	Agency	Present(x)/Absent()/ Alternate Present (*)
Sue Reilly Beth Bendik*	Texas Parks and Wildlife Department	
Hollie Hischer Bierbauer	Texas Division of Emergency Management	
Jami McCool Kristin Lambrecht*	Texas Department of Agriculture	Х
Allen Nash	Texas State Soil and Water Conservation Board	
Kris Robles Teresa Williams*	General Land Office	
Ryke Moore	Texas Water Development Board (TWDB)	Х
Joel Klumpp	Texas Commission on Environmental Quality	
Don Durden	Public	
Doris Cooksey	Region 12 Liaison	X
Patrick Brzozowski Scott Hartl*	Region 10 Liaison	

Quorum:

Quorum: Yes

Number of voting members or alternates representing voting members present: 12

Number required for quorum per current voting positions of 15: 8

Other Meeting Attendees:

Lauren Willis, GBRA (Facilitator)
Carl Westergard, GBRA (IT)
Jay Scanlon, Freese & Nichols, Inc.
Morgan White, Freese & Nichols, Inc.
Daniel Harris, Scheibe Consulting
Sarah Weber, Doucet
Velma Danielson, Blanton & Associates
Dennis Engelke, Caldwell County
Bill Barker, Great Springs Project

Jet Hays, TX GLO
James Blunt, TDEM
Kathy Roecker, City of Kyle
Mayor S.H. "Steve" Sucher
Carly Farmer, City of New Braunfels
Lawrence Spradley, City of New Braunfels

All meeting materials are available for the public at: http://www.quadalupeRFPG.org

AGENDA ITEM NO. 1: Call to Order

Chairman Miller called the meeting to order at 2:04 PM. Lauren Willis called roll of the planning group members to record attendance and a quorum was established.

AGENDA ITEM NO. 2: Welcome

Chairman Miller welcomed members to the meeting.

AGENDA ITEM NO. 3: Approval of minutes from the April 5, 2023 Region 11 RFPG Meeting.

Chairman Miller opened discussion on approving the minutes from the April 5, 2023 Region 11 RFPG Meeting.

A motion was made Ken Gill to approve the April 5, 2023 Region 11 RFPG Meeting minutes John Johnston seconded the motion. The meeting minutes were approved by consensus.

AGENDA ITEM NO. 4: Region 11 Guadalupe RFPG Chair Updates

Chairman Miller updated the RFPG on the following items.

- TWDB is working with the University of Texas at Austin to research and develop a flood-specific social vulnerability index (SVI) for Texas that considers and utilizes parameters applicable and relevant to flooding. The research team is seeking to interview flood experts and relevant stakeholders to help inform the SVI research model development and index construction. Dr. Kimberly Meitzen was recommended to the TWDB for the Guadalupe RFPG representative.
- Kevin Stone represented the Industries interest category and resigned from the RFPG. Industries are defined as corporations, partnerships, sole proprietorships, or other legal entities that are formed for the purpose of making a profit and that are not small business. The position will be posted on May 4th and open until Monday, June 5th.

AGENDA ITEM NO. 5: Texas Water Development Board (TWDB) Updates

Ryke Moore reviewed the following items: (1) the Guadalupe RFPG has a payment request in with TWDB, and (2) TWDB is soliciting stakeholder feedback on proposed rule changes until May 22, 2023.

AGENDA ITEM NO. 6: Guadalupe Region 11 RFPG Sponsor Guadalupe-Blanco River Authority (GBRA) Updates

Lauren Willis reviewed that Amendment No. 2 between FNI and GBRA was signed by GBRA and sent to FNI for signature.

AGENDA ITEM NO. 7: Discussion and potential action regarding administrative expenses to be submitted to the Texas Water Development Board for reimbursement.

Lauren Willis reviewed the administrative costs for FY23Q2 (December 1, 2022 – February 28, 2023).

A motion was made by Ron Fieseler to approve the administrative expenses for FY23Q2 for reimbursement. Tara Bushnoe seconded the motion. The vote passed by a vote of 12 Ayes, 0 Nays.

AGENDA ITEM NO. 8: Presentations: Texas General Land Office (GLO) Funding and Ongoing Studies Update

This presentation was made by Jet Hays with the Texas General Land Office (GLO).

AGENDA ITEM NO. 9: Discussion and potential action regarding Region 11 RFPG Technical Consultants work and schedule.

Jay Scanlon with Freese & Nichols overviewed the agenda. Morgan White with Freese & Nichols reviewed the Texas Water Development Board Nature-based Solutions for Flood Mitigation Guidance Manual and other TWDB Research efforts.

a. Discussion and potential action approving additional recommendations to Chapter 8: Legislative, Administrative, and Regulatory Recommendations.

Jay Scanlon led the discussion reviewing Chapter 8 additional recommendations for the following items.

- 1. Administrative 8.2.14. Hydraulic Modeling: Encourage communities to consider Manning's n-values and channel conditions that reflect anticipated conditions if a channel is not maintained.
- 2. Administrative 8.2.14. Encourage communities to use ultimate development land use conditions in the development of future flows and use the future flows to develop regulatory floodplains and future flood mitigation projects.
- 3. Administrative 8.2.14. Encourage communities to incorporate storm shifting to validate 100-year flow estimates. Hydrologic modeling has significant uncertainty.
- 4. Administrative 8.2.14. Encourage communities to require discussions of modeling variables/parameters and techniques within design reports.

- 5. Section 3.1.3 Consideration of Recommendation or Adoption of Minimum Floodplain Management Practices. The Guadalupe RFPG encourages Sponsors to review Chapter 8 to understand the types of standards that could be included such as adopting higher floodplain standards, modeling requirements, and consideration for the inclusion of nature-based solutions.
- 6. Section 3.2.1 Goal Development Process. The RFPG encourages Sponsors to review Chapter 8 and encourages consideration of nature-based solutions in development of potential future projects, TWDB educational, training, and guidance material, and how nature-based solutions factor into the evaluation of potential projects.
- 7. Administrative 8.2.15. TWDB should leverage available state and federal programs to prioritize the preservation and restoration of natural or pre-development hydrology.
- 8. Administrative 8.2.19. Review State-wide Flood Planning programs in other states to determine if there are any initiatives that would be appropriate to include in the Texas State Flood Planning process.
- 9. Administrative 8.2.16. TWDB should consider additional incentives to encourage the incorporation of nature-based solutions in flood mitigation projects.
- 10. Administrative 8.2.17. TWDB should evaluation the potential to use ongoing research projects to develop and provide a future flood hazard dataset to the Regional Flood Planning Groups for use in the second planning cycle.
- 11. Administrative 8.2.18. TWDB should review the list of critical facilities to determine if additional types (such a industrial facilities or superfund sites) should be included.

A motion was made by Lon Shell to approve the additional recommendations for Chapter 8. John Johnston seconded the motion. The motion passed by unanimous consent.

b. Discussion and potential action on recommending additional Flood Mitigation Actions in the Amended 2023 Guadalupe Regional Flood Plan.

Morgan White led the discussion reviewing the additional Flood Mitigation Actions.

1. Task 12 Flood Mitigation Evaluations (FME) to Flood Mitigation Projects (FMP)

FMP_ID	FMP_NAME
113000070	Victoria County Nursery Road LWC
113000071	Victoria County Parsons Road LWC
113000072	Comal County River Road LWC
113000085	City of Kerrville First Street Low Water Crossing
113000086	City of Kerrville Fourth Street Low Water Crossing
113000090	City of San Marcos McKie Street at Willow Springs Creek Improvements

A motion was made by John Johnston to approve the Task 12 FMEs to be changed to FMPs. Ken Gill seconded the motion. The motion passed by unanimous consent.

2. New Flood Mitigation Projects (FMPs) in response to Final Plan Public Comments

FMP_ID	FMP_NAME
113000070	Victoria County Nursery Road LWC
113000071	Victoria County Parsons Road LWC
113000072	Comal County River Road LWC
113000085	City of Kerrville First Street Low Water Crossing
113000086	City of Kerrville Fourth Street Low Water Crossing
	City of San Marcos McKie Street at Willow Springs
113000090	Creek Improvements

A motion was made by Ron Fieseler to approve the new FMPs in response to the Final Plan public comments. Steven Fonville seconded the motion. The motion passed by unanimous consent.

3. Caldwell County Flood Infrastructure Fund (FIF) Planning Study

FMP_ID	FMP_NAME
113000074	Caldwell County CR 141 @ Hines Branch
	Caldwell County SH 80 Low Water Crossing
113000075	Improvements @ Morrison Creek
113000076	Caldwell County Salt Branch Drainage Improvements in Luling
113000077	Caldwell County CR 233 and FM 2001 @ Plum Creek
	Caldwell County Plum Creek Channel Improvements
113000078	Near CR 227
	Caldwell County Hemphill Creek Drainage
113000079	Improvements Near FM 1984
113000080	Caldwell County US 183 @ Clear Fork Plum Creek
113000081	Caldwell County Brushy Creek Channel Improvements Near Las Estancias II
113000082	Caldwell County Boggy Creek Channel Improvements Near SH 142
113000083	Caldwell County CR 218 @ Boggy Creek and Clear Fork Plum Creek
113000084	Caldwell County CR 227 @ Brushy Creek

A motion was made by Lon Shell to approve the FMPs generated from the Caldwell County Flood Infrastructure Fund Planning Project. Ken Gill seconded the motion. The motion passed by unanimous consent.

4. Caldwell County Flood Infrastructure Fund Planning Study

FME_ID	FME_NAME
	Caldwell County Plum Creek Near US 183 and I-10
111000152	Intersection
111000153	Caldwell County FM 1322 @ Plum Creek
111000154	Caldwell County CR 146 @ Plum Creek
111000155	Caldwell County CR 230 @ Clear Fork Plum Creek
111000156	Caldwell County CR 159 @ Spanish Oak Creek
111000157	Caldwell County Cowpen Creek Near Dove Hill Drive
111000158	Caldwell County CR 221 and CR 233 @ Elm Creek
111000159	Caldwell County McMahan VFD @ Tenney Creek
111000160	Caldwell County Rolling Oaks @ Ebbon Road
	Caldwell County Hemphill Creek Between SH 142 and SH
111000161	80
111000162	Caldwell County Dickerson Creek Near CR 111
111000163	Caldwell County CR 103 @ Morrison Creek
111000165	Caldwell County CR 208 @ Plum Creek
111000166	Caldwell County Mebane Creek Channel Improvements
111000167	Caldwell County Mebane Creek Floodwall
111000168	Caldwell County Town Branch Detention
111000164	Caldwell County FEWS

A motion was made by Lon Shell to approve the FMEs generated from the Caldwell County Flood Infrastructure Fund Planning Study. John Johnston seconded the motion. The motion passed by unanimous consent.

5. San Marcos River Foundation/Edwards Aquifer Authority

FMP_ID	FMP_NAME
113000091	Edwards Aquifer Authority and San Marcos River Foundation Katz Recharge Conservation Easement
113000092	Edwards Aquifer Authority and San Marcos River Foundation Peters Recharge Conservation Easement
113000093	Edwards Aquifer Authority and San Marcos River Foundation Scull Crossing Flood Mitigation Conservation Easement
113000094	Edwards Aquifer Authority and San Marcos River Foundation Berry Riparian Flood Mitigation Conservation Easement
113000095	Edwards Aquifer Authority and San Marcos River Foundation Turner Riparian Flood Mitigation Conservation Easement

A motion was made by Kimberly Meitzen to approve the FMPs requested by the San Marcos River Foundation. Annalisa Peace seconded the motion. The motion passed by unanimous consent.

6. Additional Sponsor requested Flood Mitigation Evaluations (FMEs)

FME_ID	FME_NAME
444000450	City of New Braunfels River Road (Lakeview Blvd –
111000150	Loop 337)
	City of San Marcos USACE Regional Flooding
111000169	Mitigation Bypass Channel Project Planning
111000176	Goliad County Drainage Master Plan
111000170	Guadalupe County Drainage Master Plan
111000171	City of San Marcos Drainage Master Plan
111000172	City of San Marcos Atlas 14 H&H Model Updates
111000173	Kendall County Drainage Master Plan
	City of San Marcos Gauges for Phase 2 of city-wide
111000174	FEWS
111000175	Comal County Drainage Master Plan
	City of San Marcos Upper San Marcos Site 4 & 5
111000177	Dam Evaluations
111000178	City of Seguin Drainage Master Plan

A motion was made by Lon Shell to approve the Additional Sponsor requested FMEs. John Espinoza seconded the motion. The motion passed by unanimous consent.

AGENDA ITEM NO. 10: Discussion and potential action regarding the Terms of Office for the initial Guadalupe RFPG voting and non-voting members accordance with the by-laws.

All initial voting members term expires on July 10, 2023 along with any added non-voting members. Members drew slots for additional terms of 2 years or 5 years.

Interest Category	First Name	Last Name	Term Expiration
Agricultural	Doug	Miller	July 10, 2028
Counties	John A.	Johnston	July 10, 2025
Counties	Lon	Shell	July 10, 2028
Electric generating utilities	Robert (Bobby)	Christmas	July 10, 2025
Environmental interests	Annalisa	Peace	July 10, 2028
Flood districts	Doug	Sethness	July 10, 2025
Industries	Vacant		July 10, 2025
Municipalities	Joe	Pantalion	July 10, 2025
Municipalities	Kenneth (Ken)	Gill	July 10, 2028
Public	Kimberly	Meitzen	July 10, 2025
River authorities	Brian	Perkins	July 10, 2025
River authorities	Tara	Bushnoe	July 10, 2028
Small business	Gian	Villarreal	July 10, 2028
Water districts	Ronald (Ron)	Fieseler	July 10, 2025
Water utilities	Steven	Fonville	July 10, 2028
Public – Non-Voting	Don	Durden	July 10, 2028

A motion was made by Lon Shell to approve the terms of office for the initial Guadalupe RFPG voting and added non-voting members. Tara Bushnoe seconded the motion. The motion passed by unanimous consent.

AGENDA ITEM NO. 11: Consider date and agenda items for next meeting

The next meeting and last meeting of the first cycle will be held on Tuesday, June 27, 2023 at 2pm at the GBRA River Annex – 905 Nolan Street, Seguin, TX 78155.

AGENDA ITEM NO. 12: Public General comments (Public comments limited to 3 minutes per speaker)

Comment from Gonzales Mayor Sucher about the City of Gonzales and the County of Gonzales. Tinsley Creek Flooding is one of his top three priorities. We are looking at designing and building flood retention ponds in the upper reaches of Tinsley Creek through the GLO program. The City has 3 Million coming and the County has 2.5 Million.

Discussed having a meeting in Gonzales County during the second planning cycle.

Comment from Councilman Lawrence Spradley thanking the RFPG and Board for what they've done, it	' §
very important planning. Thanked the Group for approving the two City of New Braunfels Projects.	

AGENDA ITEM NO. 13: Adjourn

Lon Shell made a motion to adjourn.	The motion was seconded	by Ron Fieseler. The	e motion passed by
unanimous consent.			

The meeting adjourned at 3:50 PM by	Chairman Miller.
Approved by the Region 11 Guadalupe	RFPG at a meeting held on June 27, 2023.
Brian Perkins, SECRETARY	
Doug Miller, CHAIR	

Region 11 Guadalupe RFPG Chair Updates

Agenda Item 4





Lauren Willis

From: Ryke Moore <Ryke.Moore@twdb.texas.gov>

Sent: Thursday, May 4, 2023 2:02 PM

To: Lauren Willis

Cc: doug@miller-miller.com; Jay Scanlon; Adam.Conner@freese.com; Morgan White; Reem Zoun; James

Bronikowski; OOP-Flood-Planning-FD; Matt Nelson; Megan Ingram

Subject: Acceptable: Region 11 Regional Flood Planning Contract with Guadalupe Blanco River Authority;

Contract No. 2101792496, Final Regional Flood Plan

Dear Ms. Willis,

Congratulations on the completion and submittal of your final 2023 Regional Flood Plan!

TWDB staff have completed reviewing the final submittal and found the deliverable to be acceptable in accordance with Section II, Article III, Item J of the referenced contract. We tentatively anticipate presenting the regional flood plan to the TWDB Board for consideration for approval in July 2023.

As noted during the review of the draft regional flood plan, in cases where there are any discrepancies in data, the geodatabase dataset will supersede other data and the TWDB will utilize the geodatabase dataset when developing the state flood plan.

If you have any questions, please contact me at (512)475-1564 or via email at Ryke.Moore@twdb.texas.gov.

Sincerely,

Ryke Allen Moore, CFM | Regional Flood Planner

Flood Planning | Office of Planning | Texas Water Development Board (512) 475-1564 | ryke.moore@twdb.texas.gov

Office Hours: M-F, 7AM-4PM **TEXASFL® OD.org**

Texas Water Development Board Updates

Agenda Item 5



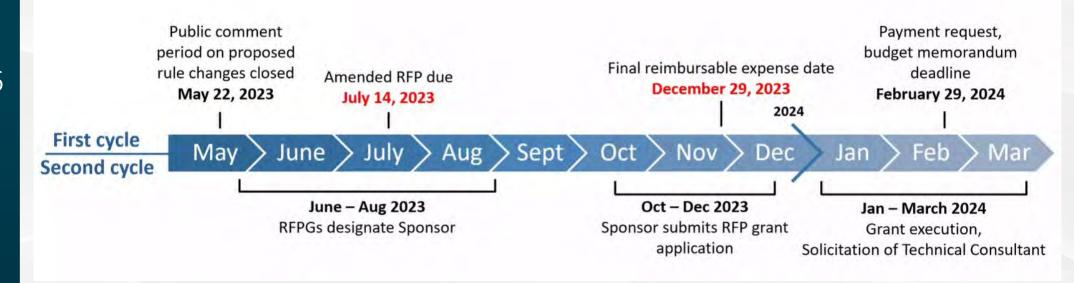
GBRA.ORG

Guadalupe Region 11 RFPG Sponsor: GBRA Updates

Agenda Item 6









Discussion and potential action regarding the solicitation to fill the vacant voting position in the Industries interest category.



Region 11 Guadalupe

Regional Flood Planning Group

The Region 11 Guadalupe Regional Flood Planning Group (RFPG) is soliciting nominations to fill one (1) voting position on the Region 11 Guadalupe RFPG.

Nominees who either operate in or have interests in the Region 11 Guadalupe RFPG are being solicited to represent the following interest groups:

Voting Members

(1 seat) Industries

The Guadalupe RFPG was established by the Texas Water Development Board on October 1, 2020, through the designation of initial flood planning group members. The Guadalupe RFPG consists of portions of Bandera, Bastrop, Blanco, Caldwell, Calhoun, Comal, DeWitt, Fayette, Gillespie, Goliad, Gonzales, Guadalupe, Hays, Karnes, Kendall, Kerr, Lavaca, Real, Refugio, Travis, Victoria and Wilson counties lying within the Guadalupe River Basin.

Article V. Section 3 of the adopted Guadalupe RFPG Bylaws states that in order to be eligible for voting membership, a person must be capable of adequately representing the interest for which a member is sought, be willing to participate in the regional flood planning process, attend meetings, and abide by these bylaws. Industries are defined as: Industries, such as corporations, partnerships, sole proprietorships, or other legal entities that are formed for the purpose of making a profit and that are not small businesses;

Nomination forms may be submitted through email to Lauren Willis at lwillis@gbra.org, or by printing the nomination form, completing it and mailing to 933 E. Court Street, Seguin, TX 78155 Attn: Lauren Willis. Nominations must be received by 5:00pm, Monday, June 5, 2023.

Region 11 Guadalupe RFPG

Member Nomination Form

Date: U11123
Name & Email of person submitting this form (Nominator, may be the same as nominee): Matt Koone The KHM company equal com
Nominee Name: MAH KOONE
Nominee Phone: 5\Z-UZO-\\U°O
Nominee E-mail: The KHM company@9mail. (Om
Nominee Mailing Address: 1324 Saint Louis St., Gonzales, TX 78079
County in which the nominee resides: GONZAICS
Nominee Occupation: Self-employed/manufacturing
Nomination for Interest Group (Check One)
☐ Agricultural ☐ Counties ☐ Counties ☐ Electric Generating Utilities ☐ Environmental
✓ Flood Districts □ Industries □ Municipalities □ Public □ River Authorities
□ Small Business □ Water Districts □ Water Utilities
Brief bio and summary of qualifications specific to interest group EXTENSIVE KNOWLEGGE IN STRUCTURAL ENGINEERING GLONG WITH YEARS OF EXPERIENCE IN Flood mangement and mitigation. Active Community member in regards to flooding issues, with over TO years of experience. General type of flood-related knowledge, experience, and approximately number of years of being involved in flood-related issues. Water management on construction sites for 21t years, mitigate flooding on years of process.
flooding on various ranches for 20 years and over sum
quality control for brige beam manufacting and coding
for 3 years
Please provide 2 references (Name, title/affiliation, phone number) 1. Mayor Steve Sucher, Mayor of Honzales, 713-204-2945
2 Tim Crow, City Manger of Fronzales, 830-472-2815

Please list any optional attachments included (Resume, CV, Resolutions, etc.)

Discussion and potential action regarding administrative expenses to be submitted to the Texas Water Development Board for reimbursement.

Agenda Item 8

FY23Q3 (March 1, 2023 – May 31, 2023)

GBRA Salaries & Fringe	\$ 2,302.86
TOTAL	\$ 2,302.86

Approv	ved Budget	Project	Cost this Report	Cum	ulative Project Cost	Balance
\$	25,023	\$	2,302.86	\$	24,439.17	\$ 583.83

FY23Q4 (June 1, 2023 – August 31, 2023)

GBRA Salaries & Fringe	\$ 583.83
TOTAL	\$ 583.83

Approv	ed Budget	Project	Cost this Report	Cumula	ative Project Cost	Balance	
\$	25,023	\$	583.83	\$	25,023	\$ 0.00	





Discussion and potential action selecting a planning group sponsor to act on behalf of the regional flood planning group.



Discussion and potential action authorizing the RFPG sponsor to apply or request for grant funds and enter into a contract with the TWDB on behalf of the RFPG






- A. Discussion and potential action on recommending additional Flood Mitigation Actions in the Amended 2023 Guadalupe Regional Flood Plan.
- B. Discussion and potential action regarding budget memorandum No.2 to be submitted to the Texas Water Development Board.
- c. Discussion and potential action adopting the Amended Guadalupe Regional Flood Plan approving for submittal to the TWDB by July 14, 2023.









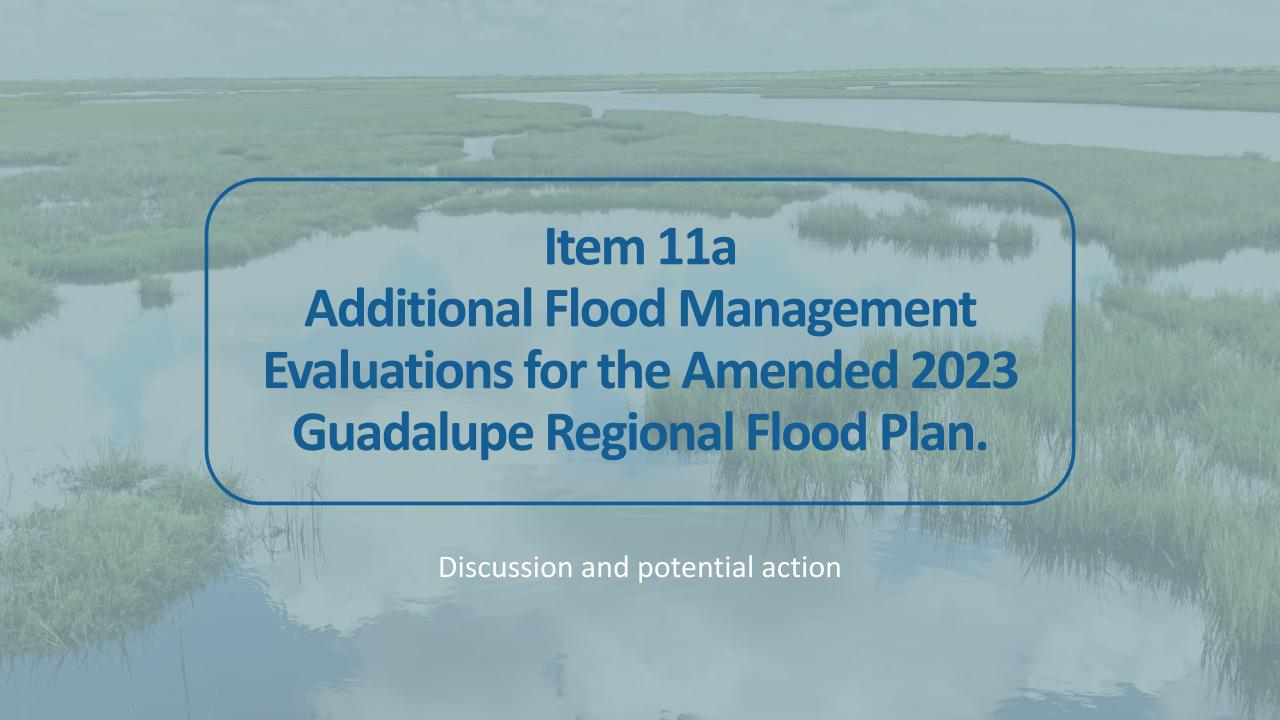
Comments from the Public - None

Recommend New FMEs in Amended Plan

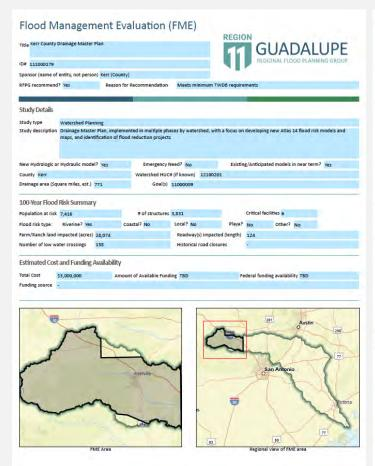
Update on Final Plan FME and FMP Enhancements

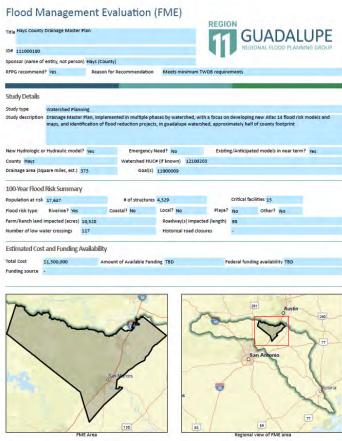
Adopt and approve submittal of July 2023 Amended Regional Flood Plan

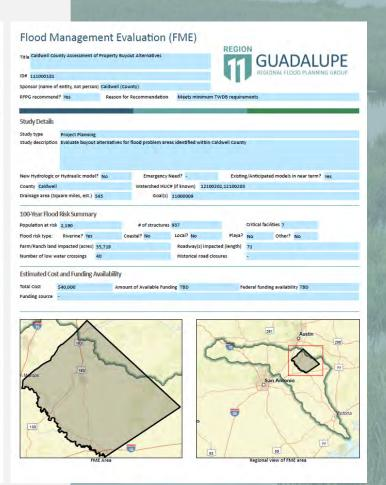
Look Ahead



FME One Pagers - Provided in Meeting Materials







Flood Management Evaluat on (FME)

Title Kerr County Drainage Master Plan

ID# 111000179

Sponsor (name of ent ty, not person) Kerr (County)

RFPG recommend? Yes Reason for Recommendat on

Meets minimum TWDB requirements



Study Details

Study type

Watershed Planning

Study descript on Drainage Master Plan, implemented in mult ple phases by watershed, with a focus on developing new Atlas 14 f ood risk models and

maps, and identification of food reduction projects

New Hydrologic or Hydraulic model? Yes

Emergency Need? No

Exist ng/Ant cipated models in near term? Yes

County Kerr

Watershed HUC# (if known)

12100201

Drainage area (Square miles, est.) 771

Goal(s) 11000009

100-Year Flood Risk Summary

Populat on at risk 7,416

of structures 3,831

Crit cal facilit es 6

Flood risk type:

Riverine? Yes

Coastal? No

Local? No

Playa? No

Other? No

Farm/Ranch land impacted (acres) 28,074

Roadway(s) impacted (length)

124

Number of low water crossings

158

Historical road closures

Est mated Cost and Funding Availability

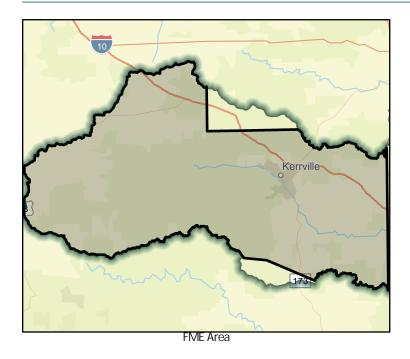
Total Cost

\$3,000,000

Amount of Available Funding TBD

Federal funding availability TBD

Funding source





Flood Management Evaluat on (FME)

Title Hays County Drainage Master Plan

ID# 111000180

Sponsor (name of ent ty, not person) Hays (County)

RFPG recommend? Yes Reason for Recommendat on

Meets minimum TWDB requirements



Study Details

Study type

Watershed Planning

Study descript on Drainage Master Plan, implemented in mult ple phases by watershed, with a focus on developing new Atlas 14 f ood risk models and maps, and identification of food reduction projects, in guadalupe watershed, approximately half of county footprint

New Hydrologic or Hydraulic model? Yes Emergency Need? No Exist ng/Ant cipated models in near term? Yes

County Hays Watershed HUC# (if known) 12100203

Drainage area (Square miles, est.) 373 Goal(s) 11000009

100-Year Flood Risk Summary

of structures 4,329 Crit cal facilit es 15 Populat on at risk 17,647

Coastal? No Flood risk type: Riverine? Yes Local? No Playa? No Other? No

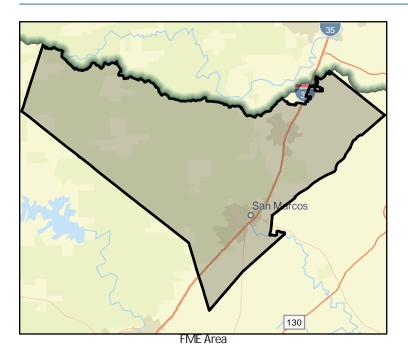
Farm/Ranch land impacted (acres) 10,528 Roadway(s) impacted (length) 98

Historical road closures Number of low water crossings 117

Est mated Cost and Funding Availability

Total Cost \$1,500,000 Amount of Available Funding TBD Federal funding availability TBD

Funding source





Flood Management Evaluat on (FME)

Title Caldwell County Assessment of Property Buyout Alternatives

ID# 111000181

Sponsor (name of ent ty, not person) Caldwell (County)

RFPG recommend? Yes Reason for Recommendat on

nendat on Meets minimum TWDB requirements



Study Details

Study type Project F

Project Planning

Study descript on Evaluate buyout alternatives for food problem areas identified within Caldwell County

New Hydrologic or Hydraulic model? No Emergency Need? - Exist ng/Ant cipated models in near term? Yes

County Caldwell Watershed HUC# (if known) 12100202,12100203

Drainage area (Square miles, est.) 545 Goal(s) 11000009

100-Year Flood Risk Summary

Population at risk 2,190 # of structures 937 Critical facilities 7

Flood risk type: Riverine? Yes Coastal? No Local? No Playa? No Other? No

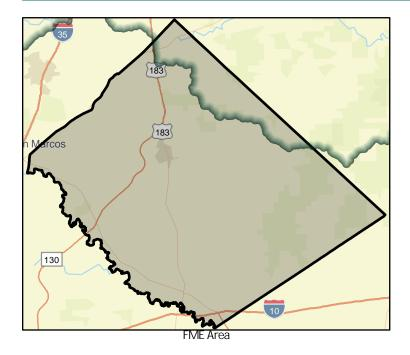
Farm/Ranch land impacted (acres) 35,719 Roadway(s) impacted (length) 71

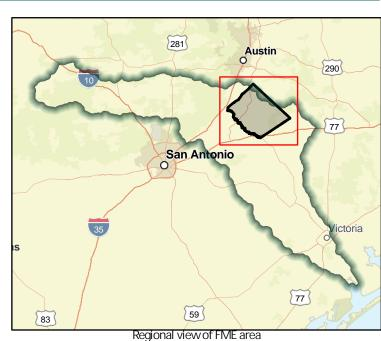
Number of low water crossings 40 Historical road closures -

Est mated Cost and Funding Availability

Total Cost \$40,000 Amount of Available Funding TBD Federal funding availability TBD

Funding source -





New FMEs requested

Email sent to RFPG members on 5/31:

- The consulting team received requests after the last RFPG meeting from local sponsors for new Flood Management Evaluations (FME) to be included in the Region 11 Guadalupe Amended 2023 Regional Flood Plan.
- The 3 new FME requests received are:
 - Kerr County Drainage Master Plan,
 - Hays County Drainage Master Plan, and
 - Caldwell County Assessment of Property Buyout Alternatives.
- Intent to be as inclusive as possible and to maximize the opportunities for communities within the Guadalupe basin to access future funding for these study efforts
- Amended Plan is drafted with the assumption that the 3 new FMEs will be included as recommended.
 - If for some reason that is not the case, we will need to ask for approval of the Amended Regional Flood Plan pending revisions to accommodate removal of these actions, or we will need to ask the RFPG to meet again before the submittal deadline on July 14th.

Item 11a **Vote to Recommend Additional Flood Management Evaluations in** the Amended 2023 Guadalupe Regional Flood Plan. **Potential Action**

RFPG approved proposal at 4/5 meeting:

Review all FMPs and add in missing data, where possible.



Updates to Approved FMPs— Water Supply Benefits

- Added indirect benefit for aquifer recharge
- Only applied to regional detention and conservation easement FMPs over rechargeable aquifers (like Edwards Aquifer).
- FMPS updated Include:
 - 113000001- Blanco County Detention on Blanco River
 - 113000044- Comal County Regional Detention on Bear Creek
 - 113000047- Gonzales County Regional Detention on Peach Creek
 - 113000069- Guadalupe County Detention on York Creek Project
 - 113000073- Kendall County Cypress Creek Detention
 - 113000091- SMRF Katz Recharge Conservation Easement
 - 113000092- SMRF Peters Recharge Conservation Easement
 - 113000093- SMRF Scull Crossing Flood Mitigation Conservation Easement
 - 113000094- SMRF Berry Riparian Flood Mitigation Conservation Easement
 - 113000095- SMRF Turner Riparian Flood Mitigation Conservation Easement

Updates to Approved FMPs — Water Supply Benefits

- Method of quantifying recharge:
- A 2002 TWDB paper titled "Groundwater Recharge in Texas" provided recharge rates in inches/year for each major aquifer and county and was then multiplied by the assumed detention pond footprint.
- This paper also includes a reference and technique used for each of their calculations if more information is needed.

Updates to Approved FMPs – % Nature Based

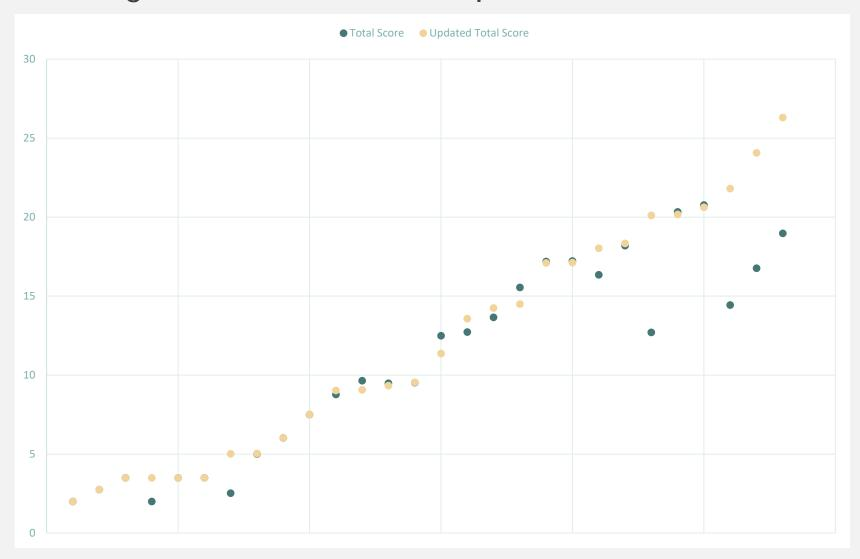
- Updated % Nature Based solution for FMPs as follows:
 - Conservation easements = 100% nature based
 - Incorporated the following categories into % Nature Based calculation:
 - Placing Topsoil and Laying Sod
 - Temporary and Permanant Erosion & Sediment Control
 - Cell Fiber Mulch

Updates to Approved FMPs – BCR

- Updated BCR for the following FMPs:
 - 113000001- Blanco County Detention on Blanco River
 - 113000044- Comal County Regional Detention on Bear Creek
 - 113000047- Gonzales County Regional Detention on Peach Creek
 - 113000069- Guadalupe County Detention on York Creek Project
 - 113000087- City of New Braunfels Nacogdoches and Faust Drainage Improvements
 - 113000088- City of New Braunfels Castell Avenue Phase 1 Drainage Improvements

Updates to FMP - Scoring

Scoring Results from FMP Updates:



RFPG approved proposal at 4/5 meeting:

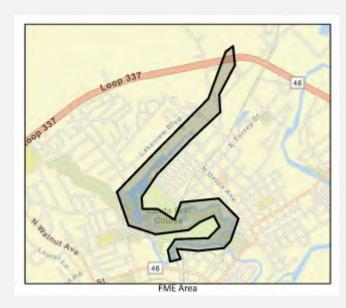
Review all final plan FMEs and adjust, as necessary, to ensure each polygon is representative of study area vs project area.



Updates to FME Boundaries

Updated FME Boundaries:

- 111000043 City of New Braunfels
 - Project planning for proposed drainage improvements to reduce flood risk in the Blieders Creek and German Creek watersheds by conveying flows to the Guadalupe River. The project is also intended to reduce flooding in the Landa Park area.
 - The Amended Plan FME covers the complete study area needed to identify people and property that could benefit from the implementation of the projects being planned.

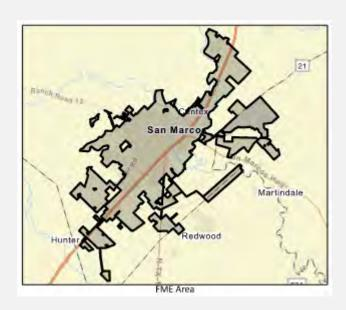




Updates to FME Boundaries

Updated FME Boundaries:

- 111000054 City of San Marcos Regional Detention Study
 - Study solutions for regional detention and water quality strategies
 - To determine the flood risk reduction of regional detention, the area to model needs to include the entire hydrologic area of the city. Detailed hydraulic analysis and project alternatives would only be studied within city limits.





Updates to FME Boundaries

Updated FME Boundaries:

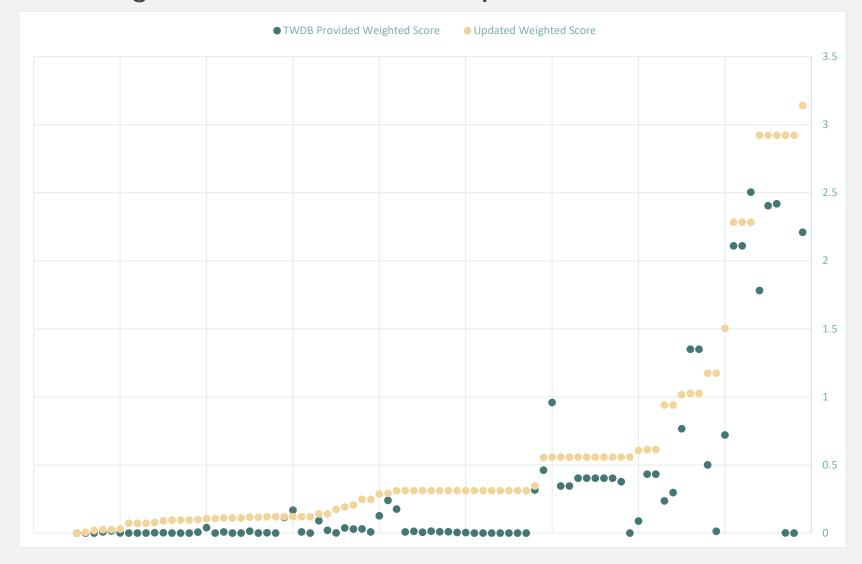
- 111000081 City of Wimberley FM 1492 at Blanco River Low Water Crossing Project Planning
 - The crossing specified in this FME is over the Blanco River. To model a major river accurately requires consideration of the entire hydrologic area. The FME study area was updated to include the area that would need to be considered to properly analyze this LWC.

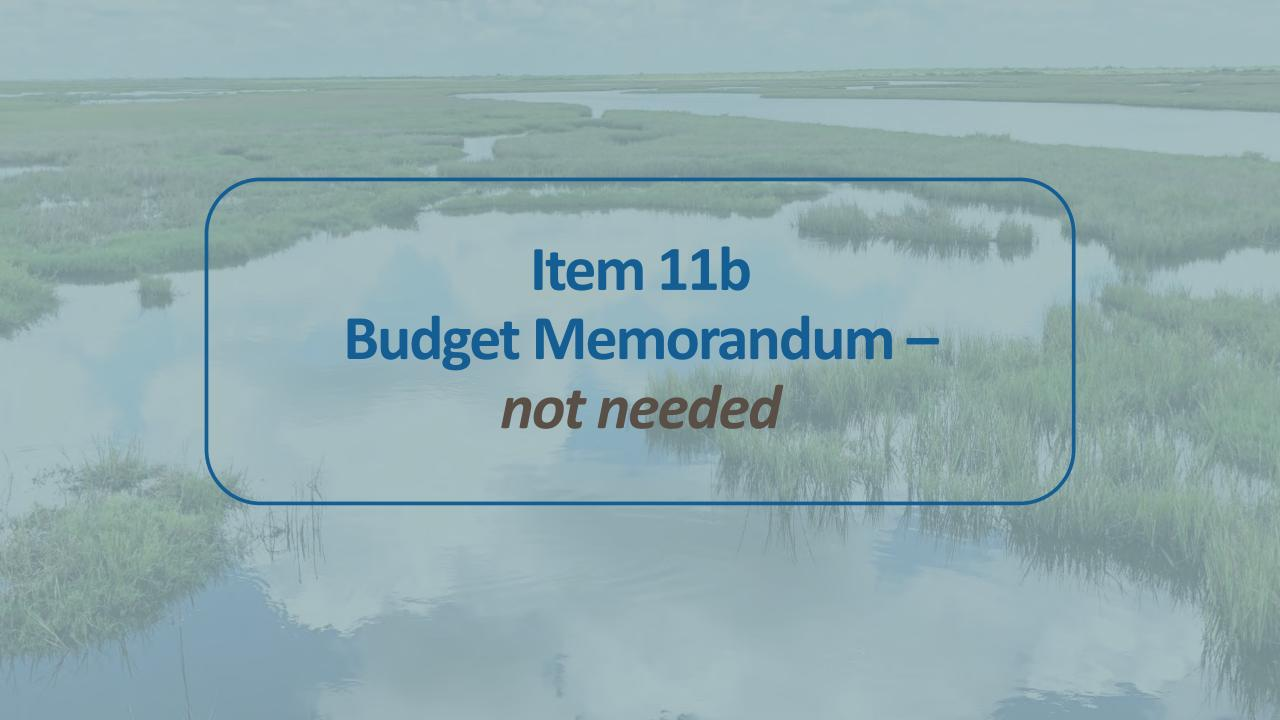




Updates to FME - Scoring

Scoring Results from FME Updates:





Item 11c **Adopt the Amended Guadalupe** Regional Flood Plan and approve for submittal to the TWDB Discussion and potential action

Key Changes in July 2023 Amended Plan

- FMEs recommended: 127 » 163
- FMPs recommended: 32 » 54
- Funding to implement all FMXs: \$782M » 1.02B
- Includes 7 new administrative recommendations
- Updates to appendices, gdb, chapter text, etc., related to these changes.

Full log of changes available in meeting materials.

Legislative Update

- Texas Legislature appropriated additional \$625M for Flood Infrastructure Fund (pending final approval by Governor)
- No clear direction given yet on timing, requirements, etc. Unclear if inclusion in a regional flood plan will be a requirement for pursuing funding before state plan adoption in 2024.
- Join the <u>TWDB mailing list</u> to be notified of further developments, including opportunities to apply.

	ook Ah	
	ead	

	Timeframe	Milestone Goals
	TODAY June 2023	June 27 Last RFPG Meeting for 1 st Cycle of Planning Vote to Adopt and Approve Amended Regional Flood Plan
	July 2023	July 14 Amended Regional Flood Plan due to TWDB
	August- Sept 2023	Resolve any TWDB comments on Amended Plan and re-submit.
	Fall 2023	Second Cycle of Regional Planning Begins 1stCycleWorkingSchedule.pdf (texas.gov) Planning Group Sponsor contracts executed.
	Winter/ Spring 2024	Solicitation and selection of second cycle technical consultant. Consultant contracts executed.

Consider date and agenda items for next meeting.

Agenda Item 12



GBRA.ORG

Public general comments – limit 3 minutes per person

Agenda Item 13





Adjourn

Agenda Item 14



GBRA.ORG